

Notice is hereby given that an ordinary meeting of the Foxton Community Board will be held on:

Date: Monday 3 April 2017

Time: 6.00 pm

Meeting Room: Manawatu College Library

Venue: Ladys Mile

Foxton

Foxton Community Board OPEN AGENDA

MEMBERSHIP

Mr David Roache Chairperson **Deputy Chairperson** Ms Tricia Metcalf

Members

Mr David Allan Mr John Girling Ms Jenny Lundie Cr Ross Brannigan

Reporting Officer Meeting Secretary

Mr David Clapperton Mrs Karen Corkill

(Chief Executive)

Contact Telephone: 06 366 0999 Postal Address: Private Bag 4002, Levin 5540 Email: enquiries@horowhenua.govt.nz Website: www.horowhenua.govt.nz

Full Agendas are available on Council's website www.horowhenua.govt.nz

Full Agendas are also available to be collected from: Horowhenua District Council Service Centre, 126 Oxford Street, Levin Foxton Service Centre/Library, Clyde Street, Foxton, Shannon Service Centre/Library, Plimmer Terrace, Shannon and Te Takere/Library, Bath Street, Levin



ITEM	TA	BLE OF CONTENTS	PAGE	
PRC	CE	DURAL		
1	Apol	ogies	5	
2	Publ	ic Participation	5	
3	Late	Items	5	
4	Decl	arations of Interest	5	
5	Conf	firmation of Minutes – Open & In Committee 20 February 2017	5	
6	Anno	ouncements	5	
REF	OR'	TS		
7	Repo	orts		
	7.1	Monitoring Report to 3 April 2017	7	
	7.2	Chief Executive's Report to 3 April 2017	17	
	7.3	Proposed Changes to the Areas Dogs are allowed in the Kere Kere Ward	41	
	7.4	Resource Consenting (Planning) Matters Considered Under Delegated Authority	l 45	



1 Apologies

2 Public Participation

Notification to speak is required by 12 noon on the day of the meeting. Further information is available on www.horowhenua.govt.nz or by phoning 06 366 0999.

3 Late Items

To consider, and if thought fit, to pass a resolution to permit the Council to consider any further items which do not appear on the Agenda of this meeting and/or the meeting to be held with the public excluded.

Such resolution is required to be made pursuant to Section 46A(7) of the Local Government Official Information and Meetings Act 1987, and the Chairperson must advise:

- (i) The reason why the item was not on the Agenda, and
- (ii) The reason why the discussion of this item cannot be delayed until a subsequent meeting.

4 Declaration of interest

Members are reminded of their obligation to declare any conflicts of interest in writing they might have in respect of the items on this Agenda.

5 Confirmation of Minutes

- 5.1 Meeting minutes Foxton Community Board, 20 February 2017
- 5.2 Meeting minutes In Committee Meeting of the Foxton Community Board, 20 February 2017

6 Announcements

New Zealand Police

Sergeant Dave Fraser has been invited to address the meeting.



Monitoring Report to 3 April 2017

File No.: 17/118

1. Purpose

To present to Foxton Community Board the updated monitoring report covering requested actions from previous meetings of the Community Board.

2. Recommendation

- 2.1 That Report 17/118 Monitoring Report to 3 April 2017 be received.
- 2.2 That this matter or decision be recognised as not significant in terms of s76 of the Local Government Act 2002.

Attachments

No.	Title	Page
Α	Foxton Community Board Monitoring Report from 2012	8

Confirmation of statutory compliance

In accordance with section 76 of the Local Government Act 2002, this report is approved as:

- a. containing sufficient information about the options and their benefits and costs, bearing in mind the significance of the decisions; and,
- b. is based on adequate knowledge about, and adequate consideration of, the views and preferences of affected and interested parties bearing in mind the significance of the decision.

Signatories

Author(s)	David Clapperton Chief Executive	PM Clafferto.
Approved by	David Clapperton Chief Executive	PM Clafferton.



Meeting Date	Item No.	Item Description	Resolved/ Proposed Action	Responsible Officer	Action by	Date Completed	Officer Comment
17 Feb 2014 17 Aug 2015	14/32	Sand Dune Management - Surf Club Car Park	•	A Nelson	•	On-going	Lachie Grant from Land Vision has been engaged to model likely effects of reduction of the rear sand dunes at Foxton Beach car-park. Land Vision will be working with Council Officers to apply for ongoing maintenance consent for dune management. It was suggested that Officers view the
19 Oct 2015							dune management work done at the entrance to Himatangi Beach Back dune is subject to an existing sand management plan that was required as part of the initial consent to build the seawall. The consent allows for removal and redistribution of sand from the back dune to facilitate reestablishment of fore-dunes. Officers will be seeking to bring a report back to
07.01.2016							FCB on a proposed sand management plan for the June meeting. Officers met on 07.01.2016 on site to discuss improving access to sea front for pedestrians and potential installation of road crossing. Discussions are

Monitoring Report to 3 April 2017



	I			1 =	1		
Meeting	Item	Item	Resolved/	Responsible	Action	Date	Officer Comment
Date	No.	Description	Proposed Action	Officer	by	Completed	
							ongoing and a report will be brought
							back to FCB on any proposals as part
							of the sand management plan.
18 April			Surf Club Building				
2016			Frontage – sand				
			build up				
01 June							LandVision Report is complete and a
2016							briefing will be held following the June
15 Aug							FCB meeting.
2016							A report to come to the September
							2016 Board meeting.
_							
19 Sept							Workshop to be held within the next
2016							fortnight.
00.0.40040							
03 Oct.2016							Workshop complete
20 Fab			Donout required on	A Nieleen	2 0 0 0 0 1		
20 Feb			Report requested on	A Nelson	3 April 2017		
2017			addressing the dunes at the front of		2017		
19 Δμα	14/674	Target	the carpark	A Nelson		On going	Discussions to be undertaken with
18 Aug 2014 –	14/0/4	<u>Target</u> Reserve		A NEISUII		On-going	lessees to understand their vision for
17 Aug		Strategic					the future of the Reserve. Discussed at
2015		Plan					a Board briefing on 30/09/2015.
21 Sept		1 1011					a board briefing on 30/03/2013.
2015							Funding for entrance still in budget but
2010							to be progresses when forward
				<u>l</u>			Lo be progresses when forward

Monitoring Report to 3 April 2017



	T #4	T #4		- · · ·			
Meeting	Item	Item	Resolved/	Responsible	Action	Date	Officer Comment
Date	No.	Description	Proposed Action	Officer	by	Completed	
19 Oct 2015							planning takes place
16 Nov 2016							A report to be requested from Council on Target Reserve and where it sat within Council's Property Strategy.
							Levin Pistol Club interested in remaining on site. The club has a current lease that expires in October 2020 with a Right of Renewal for a further 10 years
							Foxton Golf Club has written to Council for financial assistance. The club wishes to remain on site and has a current lease that expires in July 2020. The club has an existing right of renewal under the current lease for a further 10 years
18 July 2016							Council request to the Club for a ten year Business Plan had been changed
15 Aug 2016							to a five year plan. Receipt awaited. Further complaint re Pistol Club. Mr Roache to discuss with Cr Brannigan.
19 Sept 2016							Further complaint received. Mr Roache yet to discuss with Cr Brannigan.
15 Feb 2016	16/59	Feasibility of Installing a	THAT the Foxton Community Board	A Nelson		March 2016	It was requested this item stay on the Monitoring report until the toilet was



Meeting	Item	Item	Resolved/	Responsible	Action	Date	Officer Comment
Date	No.	Description		Officer	by	Completed	
			Proposed Action recommends to Council that the funds allocated for the extension of the Foxton Cemetery be reallocated and used to install a new toilet/ablution facility at the Foxton Cemetery in the 2016/2017 financial year.				Site meeting held with the recommendation from the Board that the toilet be located by the car park. Mr Nelson would be contacting Mrs Huzziff re water supply. Slight delay in construction to ensure it fitted in with the plan for the new entrance. Report to come to the September 2016 Board meeting.
22.09.2016							Workshop with Funeral Directors and Monumental Masons – General support for the roading proposal and installation
03 Oct 2016							Work shop has been held on the proposal with general agreement on the roading proposal from Foxton

Monitoring Report to 3 April 2017



Meeting Date	Item No.	Item Description	Resolved/ Proposed Action	Responsible Officer	Action by	Date Completed	Officer Comment
15.11.2016							Roading have indicated following a review the initial proposed exit does not satisfy safety criterion and have indicated the exit should be moved toward the West boundary. They have similarly advised that their contractor will be unable to commence the work until the New Year due to maintenance commitments.
21 March 2016	16/16	Chief Executive's Report – Kings Canal and Purcell Street Stormwater Catchment	THAT the Foxton Community Board submits to the Horizons Regional Council's 2016/17 Annual Plan on Kings Canal and the Purcell Street Stormwater Catchment requesting a review of the Kings Canal and Purcell Street Stormwater Catchment to look at increasing the level of service.	D Clapperton	March 2017		HRC and HDC Officers and a Good Earth Matters consultant met in Nov 16 to review progress on the Catchment Management Plan for Foxton. Storm water management for much of Foxton relies on soakage with consequential limitations, particularly in wet antecedent conditions and / or long duration storm events. As a consequence the existing reticulated network is limited. A summary of the CMP report to HRC will be presented to HDC – date pending.



Meeting Date	Item No.	Item Description	Resolved/ Proposed Action Report for the Board	Responsible Officer	Action by	Date Completed	Officer Comment
2016			requested by year end				
20 Feb 2017			CE to confirm with Horizons when a report would come to the Board				
15 Aug 2016	16/341	Foxton River Loop Working Party	Mr Roache to follow up with Robin Hapi re written approval awaited from the three iwi	D Roache			Mr Hapi agreed to facilitate a meeting
19 Sept 2016							with the three iwi. Meeting not yet held.
21 Nov 2016		Foxton & Foxton Beach Water	THAT the issue of Foxton and Foxton Beach water be placed on the Monitoring Report.	P Gaydon			
			Results of Foxton Beach greensand filtration trial to be brought back to the April Board meeting				At this point we have been running the trial for a week and not yet had any analytical results.
	16/605	CE's Report - Foxton Beach	THAT the Foxton Community Board requests an updated	D Clapperton		Completed 20 Feb 2017	Completed



Meeting Date	Item No.	Item Description	Resolved/ Proposed Action	Responsible Officer	Action by	Date Completed	Officer Comment
		Freeholding	report on opening up				
		<u>Account</u>	further sections in				
			the Forbes Road				
			Subdivision.				
		Roore Street	THAT the Roore	P Gaydon			Tatanas will be doing a CCTV of the
		<u>Drainage</u>	Street drainage				drain during the week of 20 March or 27
			issue raised by Mr				March 2017
			Hutching be placed				
			on the Monitoring				
		la ana a aire a	Report.	D. Olamanantan			Lladay dia sussia a
		Increasing	THAT the Foxton	D Clapperton			Under discussion
		parking	Community Board requests an Officer's				
		capacity in Thomas	report on increasing				
		Place	the parking capacity				
		<u>Flace</u>	in Thomas Place,				
			Foxton Beach.				
20 Feb	17/32	CE's Report	THAT the Foxton	D Clapperton			
2017		- Electronic	Community Board				
		Sign –	submits to Council's				
		Manawatu	Annual Plan process				
		<u>College</u>	supporting the				
			provision of an				
			electronic sign at				
			Manawatu College.				
	17/26	<u>Draft Local</u>	THAT the Foxton				
		Alcohol	Community Board				
		Policy	records its intention				
		Consultation	to make a			1	



Meeting Date	Item No.	Item Description	Resolved/ Proposed Action	Responsible Officer	Action by	Date Completed	Officer Comment
			submission to the Draft Local Alcohol Policy.				
	17/39	Foxton Beach Reserves Investment Plan	THAT the Foxton Community Board approves the Foxton Beach Reserves Investment Plan and recommends that officers now take it to Council for adoption	D Clapperton		Completed 15 March 2017	



Chief Executive's Report to 3 April 2017

File No.: 17/119

1. Purpose

To present to the Foxton Community Board, for information, issues relating to the Foxton Community Board area.

2. Recommendation

- 2.1 That Report 17/119 Chief Executive's Report to 3 April 2017 be received.
- 2.2 That this matter or decision be recognised as not significant in terms of s76 of the Local Government Act 2002.

3. Issues for Consideration

3.1 **Te Awahou Nieuwe Stroom**

Good progress is being made on the construction. All services in the western end of the building have been diverted; a Mauri stone-laying ceremony was held on Sunday 26 March; the western lounge piling and foundations will be completed by week's end; a funding application was lodged with the Ministry of Culture and Heritage for \$1,026m. Claims on lotteries funding granted to date are to commence over the next month. The project will see the investment of wifi infrastructure that will cover all of Flax Mill Reserve and across to the Foxton Pool.

Photos attached.

3.2 **Dog Signs on Sunset Walkway**

Concerns have been raised by the Foxton Community Board regarding signage related to dogs on Sunset Walkway, Foxton Beach. The Parks & Property team has assessed the existing signage, particularly in relation to the RAMSAR site boundary where no dogs are allowed. Sunset Walkway, Holben Reserve and Flagstaff Reserve are important pathway linkages through the Foxton Beach area, and the dog bylaw proposals allow dogs on leashes on that walkway and on those reserves. The existing signage on the large information signs, and the smaller 'no dogs' signage (related to the RAMSAR site) are all in compliance with the proposed dog bylaw, and the RAMSAR site objectives.

Parks and Property have been in touch with the Manawatu Estuary Trust where the initial request for signage originated. No concerns have been raised with the team via that interaction about the existing placement or type of sign. We are therefore at something of a loss to progress this matter. The parks and property team would be happy to receive some further direction from the Foxton Community Board on the specific issues relating to this matter. Contact person is SeanH@horowhenua.govt.nz

3.3 Foxton Beach Sand Dunes

As per the attached note.

Our current understanding is that we can undertake lowering of the car-park dunes under the existing resource consent but this does not extend to the foredune. We are seeking some further clarification from Horizons as there seems to be some confusion whether the activity is non-complying in which case lowering would not be allowable.



3.4 Foxton Water Update

- (i) The design and the treatment process recently put in place for Manganese (Mn) removal remains excellent with acceptable Disinfection By-Products. The only issue observed so far is the need to change the PLC programme to lower the flow during backwash as the remaining filter is having its load doubled and puffing turbidity. This is being worked on.
- (ii) For the reporting period we have received zero complaints regarding colour.
- (iii) The flushing of the system has been changed from the bottom of the Town to the top, and John Shailer reports that the flushes are now almost clear, and that they probably need to be reduced in frequency in future.

3.5 Water Reservoir Foxton

David Clapperton is undertaking Consultation with iwi regarding the location of the Foxton Water Tank.

3.6 Foxton Wastewater Treatment Plant Hearing

The Court hearing is scheduled for the week of 27-31 March 2017. The Foxton Community Board is a s274 party and attended the pre-conference hearing earlier in this month.

3.7 Petition - Continue with Foxton Main Street Upgrade

Attached is a petition received on 24 March 2017 which the petitioner, Lindsay Sanson, has requested be brought to the Foxton Community Board. The content is self-explanatory.

3.8 Foxton Beach Freeholding Account

Attached to this report is a copy of the updated Foxton Beach Freeholding Fund projected forecast to 31 January 2017.

Attachments

No.	Title	Page
Α	Pictures - Te Awahou Nieuwe Stroom – March 2017	20
В	Property and Parks response to FCB regarding Foredune at Foxton Beach carpark raised by David Roach.	24
С	Petition - Continue with Foxton Main Street Upgrade - Lindsay Sanson - 24 March 2017	26
D	Financial Reporting - Foxton Beach Freeholding Forecast - Feb 2017	39

Confirmation of statutory compliance

In accordance with section 76 of the Local Government Act 2002, this report is approved as:

- a. containing sufficient information about the options and their benefits and costs, bearing in mind the significance of the decisions; and,
- is based on adequate knowledge about, and adequate consideration of, the views and preferences of affected and interested parties bearing in mind the significance of the decision.




Signatories

Author(s)	David Clapperton Chief Executive	PM Clafferton.
Approved by	David Clapperton Chief Executive	PM Clafferton.




Te Awahou Nieuwe Stroom - March 2017






















Note to Foxton Community Board Regarding Foxton Beach Sand Dunes

At the Foxton Community Board meeting of 20.02.2017 a request was made by the Chair to clarify the current position in relation to lowering the foredune at Foxton Beach car-park to improve amenity views. The following note addresses that query and outlines current proposals in relation to the sand dunes at Foxton Beach.

Rear/Car-Park Dunes

The sand dunes at Foxton Beach are subject to resource consent 102904/1. The resource consent has a number of conditions that relate specifically to sand management. Of relevance is condition 2.c of resource consent 102904/1. 2(c) states an authorised activity is. "To maintain a sand balance consistent with that required to avoid the effects of erosion and deposition to a point 100 metres north and 100 metres south of the carpark edge"

Condition 7 (Maintenance and Reporting) of the Consent allows for the preparation of a sand management plan to facilitate transfer of sand from the northern dunes and wind-blown dunes at the rear of the car-park to the southern dunes. No reference is made to the foredune.

The sand management plan is explicit that the three triggers for sand transfer (northern and carpark dunes but not foredune) are -

- 1)build-up of sand at the back of the car park, visually assessed by council officers, or identified during monitoring surveys:
- 2) build-up of sand north of the wall identified in monitoring surveys;
- 3)loss of sand south of the wall identified in the monitoring surveys.

No sand transfer has taken place to this point from the northern dunes or car-park dunes to the southern dunes and the annual monitoring reports do not show conditions that would trigger 2 or 3 above. However, on officer assessment of sand build-up at the rear dune/car-park dunes suggests a sand transfer is necessary under item 1 above.

On this basis officers have planned to lower the rear/car-park dunes in line with the recommendations contained in the LandVision Report "Foxton Beach Management Options' presented to the Foxton Community Board in June 2016. A budget is in place for this work and it is likely work will be undertaken in August 2017 in line with the requirements of the sand management plan.

Foredune

Following the initial request by members of the Community Board in July 2015 to reduce the height of the foredune the Parks and Property team raised the matter with the Horizons compliance team. Below is the response from the Consents Planner in relation to the foredune at the time (27.07.2015).

"As discussed on site, the dune between the carpark and the beach has high habitat values, and any alteration of this dune would be a non-complying activity under rule 13-9 of the One Plan. The north and south and carpark dune do not have high habitat values, and any alteration to these dunes would be discretionary activities under rule 13-7 of the One Plan."

Following presentation of the LandVision report in June 2016 to the Foxton Community Board a complaint was made to Horizons that the seawall is causing erosion of the foredune at Foxton Beach. The Horizon's compliance officer undertook an inspection on 05.08.2016 and concluded that "the seawall is not causing any erosion to the fore dunes to the north or south of the structure nor is the structure a coastal hazard". The inspector observed.



"from reading a recent article about the seawall I understand there may be additional pressure from the public to lower the fore dune that is located on top of the Foxton Beach seawall to reinstate the views of the beach from the car park. I have reviewed the seawall consent and there is no condition that would expressly allow Horowhenua DC to lower the top section of the sand dune or carry out earthworks or disturbance on the foredune. Horowhenua DC would require a separate resource consent to authorise this work."

Horizons' staff are clear that reduction of the foredune is not permitted under the existing consent. As such officers are preparing a consent application to reduce the foredune in parallel with the reduction of the sand dunes to the rear of the car-park.

Contact Officer: A Nelson.

Please accept my petition:

"We the undersigned demand that the planned upgrade to Foxton's Main Street continue as planned by Foxton Community Board and supported by the previous HDC. End the unnecessary and unwarranted delays that are to regatively impacting our businesses and community."

Background

In light of the HDC mayor continually claiming that <u>nobody</u> in Foxton wanted the Main street upgrade to happen and that there had been insufficient consultation I wanted to find out if I was indeed the only person in town to want the planned upgrade to go ahead following many years of discussion/consultation, planning and at least 4 public meetings on the same, that I attended personally.

The mayor and some of the protestors/supporters have also claimed that all main street business had been contacted and none of them wanted the street upgrade as planned to go ahead.

I personally have never been contacted on this matter and also am fully aware that the trustees and staff of the de Molen and Dutch café have never been asked for their opinions.

Also business owners in the surrounding streets have never been contacted by the mayor or any of the protesting/supporters as claimed in media and by themselves.

Practice

I chose to keep the petition/poll as authentic as possible.

By this I mean that I have not conducted an online petition as I have seen these can be easily corrupted. There were no approaches to public in person and there was no door knocking.

Instead I made just three posts to my few friends via social media (Facebook- all 67 friends and most of them are from outside New Zealand, SAD I know, but true!) that I was offering a chance for anyone to support my petition but they had to come down personally on a Saturday/Sunday in their own precious time and find me outside the memorial hall in Foxton. Hours spent gathering signatures were approximately 16 hours with the help of Mr Carl Terry (when I was unable to be there). There was no signage, or flag, or abusive posters, of false claims. One sign at the table highlighting the petition was on the table was all.



Result

You will see that there are signatures from 133 Foxton/Foxton beach residents and 17 from outside the Foxton district.

In the very short time the petition was run (I had to go back to work on Monday!) we gained a broad cross section of Foxton residents, many of whom can trace their ancestors, like myself, back to the 1860's and beyond in this area. Many of whom are rate payers and employers or are employed locally.

There were also a number of recent arrivals to town who have invested in property and business who are very keen to see the upgrade to the street completed and were as frustrated as I am about the excessive delays to a project that will enhance not just the main street but add aesthetic value to the gate way to Manawatu and Horowhenua.

Signatures include business owners, teachers, iwi members, church members, ratepayers, renter's students, pensioners and managers/staff of many local businesses.

I believe that this small and briefly held petition highlights that many Foxton people, business owners, managers, workers, pensioners, students, teachers among others strongly indicates that the council MUST go ahead and complete the planned upgrade for Foxton's main street.

Thank you for your time.

Lindsay Sanson

Foxton

Ph 0272 680 140

24 MARCH 2017



NAME	ADDRESS	PHONE	, ŞIGNATURE
Autum	The state of the s		
Scarlett			XXaulter
Lisa Madsen .			Inladsen.
Priscilla Stilborn			18 tilbon
Simone Nicholson			Smfre Loison
Ten Fellows			La nil.
Druce talloon			Palos
Riet de Gans			m. DaGonn
Edyn Cranson			ageliaior
Jarah Wallwork			fort de
Ashleigh Turner			A.C.
Christine Taylor			Calor.
Jo Puller			166:
Hick Ginner			Van
In Edward			A
Michael Bos 1			men
Soria Marsden t			10 lace
Petronella Simonis			Physimonis Todd.
Darren Scarlett!			De Colonia
Alexander			Xidell
Ali Thurston			A. Thuston
faith Mehana Linda, Kuiti			Joel nekar
The Mail	1		fallen &



NAME	ADDRESS	PHONE	SIGNATURE
Sarah Sketcher			SILLac
Lellani Iva			sale
July Serson			
Andrew Rotherhan			a. E. R.
Roewyn Petasen			Alfete.
Megan Havt			Wedgest
Mys Shothed			Add
Michelle joietsen			Middle Dietses
JO WELLS			flell
Janelle Clemen			Blement
Kennyam For			(Clay)
Peter Wilson			We we
TANYA GRAHAM			A.
m ary clough			mary
Karen Stobbe			KOSlette.
Selina Stobbe			101 6
Steven Harthan			Moulke
arofam Marshall			a
Vatraham	a may make the		/6/



	NAME	ADDRESS	PHONE	SIGNATURE
	JULIE PETERSEN			Maria
	NEIL PETERSON			NAKASI
	Pauline house			fa hu
	Lynda Shawond			O Strong 1
_	Davio Roodie			X Novel e
	Perima Bedy			Photo
	umonner.			MMonuney.
	Bonie Petersen			Dorne Born
	Pavid Ketersen			avwitte
	Ross Gordon Hong			PIPE
1	Podrica motical			
	Angela Batt			as Bath.
	Kathleen Colay			KColey
	Steve Colej			29.
	KERRYN CRAND			Coo.
	Amanda Jackson			Seekson
	Kent Jackson			Mackson
	Nicole Graham			Mahan
4	Jamie Graham			Ja



NAME	ADDRESS	PHONE	SIGNATURE
Janine Smad			Jume les
Wayn Hayriy			
Mah. Iga Hayer			Jet Vegen
Vis Blackmer			& Blackmere
Roger Clement Sam Stevens			R. Glenut.
Aston havi			the state of the s
Book Days			This.
Ross DAVIS			2com.
Nadia Dykstra Gael Tapine			Dy &
Letex Ryan			3
BRENT GRAD			
Lea Brannigan A. Welliam			OB.
i Dawa			



	NAME	ADDRESS	PHONE	SIGNATURE
	Cosalle Stephens			C. KS Coffeng
	John Stephens			3 getten.
6	Auch Awarus			Mange
(my receive			affagg.
l	Molo Peden			Chart Lake
	homa Soo			400
(From Thorly			22
	MAXINE GRAHAM			Day la E
/	Dru Clanon			W. S.
	Rebecca Nanoa			Putroa.
_	Tony Roleman			Deple .
_	Deba Aln			301
	Carl Ex, 5			All not
(Cons/Mashq			
	Laura Peterser			Dela.
	Jordan Carr			dan
	Kerily Moore			AUVIOSE
ام	110h 11/00/e	s (8) 117 (8) 170		X4/Mune_



	NAME	ADDRESS	PHONE	SIGNATURE	
	G. Mevelgh			Am Jegh	
	15anson			Lusanson	
	GSAMSON			GMSamm	
	V-J-all			Ra	
	J. Brannigan			Polerngan	
	M. Caldon			Walder.	
	A-Coley			The second second	
	N. Wison			J&how.	
	J. Wilson			Alle !	
	m Olive			Marie ;	
	Tony BISHOP			78134	
(MELLINES)			34	
	C-Thorby			March .	
	VThorby			nhorse	
	Havin Gunth			100	
	Marilyn Stras			affattatford.	
	THOMAS LAN			Thefin	
	Jan Lynn			2 Ely	1
	Deven Sanson			gr.	



NAME	ADDRESS	PHONE	₿ IGNATURE
Lawson			
J. Graham			packen.
K. Gyde			Kelije
a Street			ester
H.Street			
Askert			Mest.
E Graham			Elys !
K Howard			KHavam
N. Ellwood			
R. Brannison			
LiBrannigen			
H. Webster			ANCISE
J. Webster			FNeboter.
Callan			Callan
Llynn			1. lynn.
B Robinson			18 grasinson
L. Gottieb	1		
L. Solomon			- Koen
1ª I Solono			



NAME	ADDRESS	PHONE	SIGNATURE
Van Dylu	San-		101
her in who	70-		to toto
SERASTIAN LOMAX			(1)
JACKSON			Justy
Kevim DAW SERASTIAN COMAX JACKSON DWMME SANSON			Stives -
	4		

10





PETITION

NAME	ADDRESS	PHONE	SIGNATURE
Lisa Fath			Buth
Mayne Capi			8
Capri			CAPPA
Kery M'Chie			Ky .
Lycie Korri			K.M. Kan
Kery M'Chie Kyrie Konri Jayne Pescini			Ofesi:
Diane Couchman			Henel.
Gailyn Garner			Ser.
Bru fosel Kevin Brown			BK7
Kevin Brown			Moun
	,		
			9
5			
-			
,			



	NAME	ADDRESS	PHONE	SIGNATURE
-93	B. melntyne			Sighty
	S. Parrant			
	U. Belk			my
	G. Mifelel			Sh W
	N. Welds			600 ADD
	S. Nation RO'Sullivan			Inhlat-
				POSI
	B McDarab			100
	Lilian Giles			LOSiles
10	Trever Belle			39 VELLO
		A 200 A		
			n e	
				7
			9	
		<		
		r.		



NAME	ADDRESS	PHONE	SIGNATURE
Stephenic Pylsta FayTayLor			Shyll.
John Storg			gastis
fi Hape			JEHalv
Tayla Jevard Tannka Peta			Jan Hr
HOAN BARCLAY			Harly
JIM TITCOMBE			Aff true
Vie Thorby	-		M. Thorby
	ζ'		
P.			



Foxton Beach Free Holding Account - Projected Forecast to 30/06/2021

				ojecteu ro				
		Actu				jected Forecas	t	
		30/06/2016	28/02/2017	30/06/2017	30/06/2018	30/06/2019	30/06/2020	30/06/2021
		\$000	\$000	\$000	\$000	\$000	\$000	\$000
Balance 1st July		2,752	3,420	3,420	4,285	3,412	4,026	4,644
Interest (est) 4.3% pa		110	91	147	143	152	162	167
Land Lease Income from Pinewood Camp		28	24	30	30	30	30	30
Estimated Section Sales 6 per year		714	767	884	420	420	420	420
Development Contributions	-	279	-	- 420				
Endowment Properties freeholding		163	441	535	60	60	60	60
Rents (full year charged in October)		90	72	75	100	98	98	95
Gain on Assets sales		126	307	332	72	72	72	72
Loss on Assets sales			- 26	- 26				
Total Income	_	3,703	5,097	4,977	5,110	4,244	4,868	5,488
Less: funded items Grant - FACM Grant - Te Awahou subject to conditions				- 500				
Grant - NZ landcare trust Whitebait Creek	-	83						
Foxton Beach Reserves Projects per LTP 2015-2025	-	30		- 102		108 -	111 -	- 114
Forbes Road Sub division extention					- 1,500			
Administration	-	77						
Maintenance	-	13		- 15				
Overheads	_	80		- 15				
Total Expenditure	-	283	- 67	- 692	- 1,698 ·	- 218 -	224	- 228
Balance 30th June	_	3,420	5,030	4,285	3,412	4,026	4,644	5,260
Administration		aintenance			Overheads			
		ater	0		Depreciation -	. 9		
Legal expenses -		eneral	- 8		Rates <u>-</u>	. 3		
Valuations -	4		- 8		-	12		
Consents & Surveys -	6							
Sale costs - 4	1 17							



Proposed Changes to the Areas Dogs are allowed in the Kere Kere Ward

File No.: 17/125

1. Purpose

To provide an update to the Foxton Community Board on the proposed changes to Councils Dog Control Policy and Bylaw 2015 where the changes proposed affect the Kere Kere Ward.

2. Recommendation

- 2.1 That Report 17/125 Proposed Changes to the Areas Dogs are allowed in the Kere Kere Ward be received.
- 2.2 That this matter or decision be recognised as not significant in terms of s76 of the Local Government Act 2002.
- 2.3 That the Foxton Community Board endorses the changes proposed for the reasons outlined below.
- 2.4 That the Foxton Community Board advises the appropriate locations for dog provision signage in the Kere Kere Ward area.

3. Background/Previous Council Decisions

- 3.1 The Dog Control Policy and Bylaw 2015 were adopted by Council at a meeting held on 5 August 2015.
- 3.2 The proposed changes to the bylaw were presented to the 1 February 2017 meeting of Council, where the Foxton Community Board requested the matter be brought to the Board regarding the changes in its area.
- 3.3 This report covers the proposed changes to the Kere Kere Ward Area for the reasons set out in 4 below.

4. Issues for Consideration

- 4.1 The proposed changes to the bylaw do not affect the overall intent of the bylaw.
- 4.2 The proposed changes to the bylaw were completed in consultation with Council's Parks and Property Team.
- 4.3 Proposed changes to the areas where dogs are allowed have been made to promote the following outcomes:
 - Provide more leashed and unleashed areas for owners to exercise their dogs
 - Allow families to take their pets with them to enjoy Council's recreation sites.
 - Allow people walking dogs to transition across sites that link recreational areas, footpaths, and pathways.
 - Provide additional exercise areas within urban areas for people who walk their dogs in their neighbourhood.
- 4.4 For ease of reference in respect of the reasoning for each change in relation to the Kere Kere Ward Area, Attachment A is submitted.



4.5 When changes to the Bylaw are confirmed the intent is to erect clear and prominent signage of dog provisions around the district. The Board may wish to provide advice on the location of this signage for the Kere Kere area.

Attachments

No.	Title	Page
Α	Proposed Changes to the Dog Control Policy & Bylaw 2015 in relation to	43
	the Kere Kere Ward Area PDF	

Confirmation of statutory compliance

In accordance with section 76 of the Local Government Act 2002, this report is approved as:

- a. containing sufficient information about the options and their benefits and costs, bearing in mind the significance of the decisions; and,
- is based on adequate knowledge about, and adequate consideration of, the views and preferences of affected and interested parties bearing in mind the significance of the decision.

Signatories

Author(s)	Vaimoana Miller Customer Experience Lead	Miller
Approved by	Monique Davidson Group Manager - Customer and Community Services	Admidson.



<u>Proposed changes to the Dog Control Policy and Bylaw 2015 in relation to the Kere Kere Ward</u>

AREAS WHERE DOGS ARE ALLOWED (LEASHED AND/OR UNLEASHED)						
	LEASHED	UNLEASHED				
Foxton	 Residential streets (unless prohibited) - <u>Already exists</u> Foxton Town prohibited area (after shop trading hours) -<u>Already exists</u> Foxton Cemetery - <u>Already exists</u> Easton Park *new Seaview Garden *new Stuart Donnelly Park *new 	Victoria Park – <u>Already</u> <u>exists</u> River Loop Reserve – <u>Already exists</u>				
Foxton Beach	 Residential streets (unless prohibited) – <u>Already exists</u> Holben Parade * new Cousins Avenue Reserve <u>previously unleashed</u> Flagstaff Reserve * new Sunset Walkway * new 	Foxton Beach outside of ramp areas – <u>Already exists</u> Hennessey Street/Lowe Avenue grounds – <u>previously leashed</u> Ferry Reserve *new Hartley Street Reserve – <u>previously leashed</u>				

DETAILED CHANGES AND REASONS FOR THEM

FOXTON

Leashed changes

1. Easton Park

Links State Highway 1 to the Main Street in Foxton and is a thoroughfare.

2. Seaview Garden

This is a very popular walking area.

3. Stuart Donnelly Park

This will allow families with leashed dogs to utilise the park.

Unleashed changes

There are no changes to the unleashed areas.

FOXTON BEACH

Leashed changes

1. Holben Parade

This is a very popular walking area that provides links to local roads and the beach.

2. Cousins Avenue Reserve

This reserve is currently highly used by owners walking dogs. This change acknowledges what is already occurring.



3. Flagstaff Reserve

This reserve links Seabury Avenue to the River and is currently highly used by owners walking dogs. This change acknowledges what is currently occurring.

4. Sunset Walkway

The walkway links to the beach and is currently highly used by owners walking dogs. This change acknowledges what is already occurring.

Unleashed changes

1. Hennessey Street/Lowe Avenue grounds

This reserve links Hennessy Street East with Lowe Avenue and is not highly utilised as a recreation reserve. It is identified by the Parks and Property team as a good location to have an unleashed area.

2. Ferry Reserve

This reserve is a large reserve area of trees and plantings, and is currently used as a dog exercise area. This change acknowledges what is currently occurring.

3. Hartley Street Reserve

This reserve is in between Cousins Avenue Reserve and Sunset Walkway which are both proposed leased areas. It is identified by the Parks and Property team as an ideal reserve to have as a dog exercise area between the two.

The following Protected Wildlife in Public Places section was included in the Dog Control Policy & Bylaw 2004 but not in the Dog Control Policy & Bylaw 2015. This change is to rectify this.

PROTECTED WILDLIFE IN PUBLIC PLACES					
Public Place	Public Place Protected Wildlife Present				
Manawatu Estuary	Wrybill	On a leash			
Foreshore	Turnstone				
	Sharp-tailed Sandpiper				
	Lesser Knot				
	Curlew Sandpiper				
	Red-necked Stint				
	Banded Dotterel				
	Variable Oystercatcher				
	Bar Tailed Godwit				
	Asiatic Whimbrel				
	Least Golden Plover				
	Greenshank				
	Marsh Sandpiper				
	Little Blue Penguins				
	New Zealand Fur Seals				

DETAILED CHANGES AND THE REASONS FOR THEM

Manawatu Estuary Foreshore

The management plan for the Ramsar site indicates that unleashed dogs are a threat to wildlife. This site includes the river and Sunset Walkway and is a vital walking track access at the beach. Therefore this change is to allow dogs to be walked between the areas on leash.



Resource Consenting (Planning) Matters Considered Under Delegated Authority

File No.: 17/67

1. Purpose

To present details of decisions made under delegated authority in respect of Resource Consenting (Planning) Matters.

2. Recommendation

- 2.1 That Report 17/67 Resource Consenting (Planning) Matters Considered Under Delegated Authority be received.
- 2.2 That this matter or decision be recognised as not significant in terms of s76 of the Local Government Act 2002.

3. Issues for Consideration

The following decisions were made under delegated authority:

(i) Subdivision and Land Use Consents Approved:

Subdivision Resource Consents Approved – 10/10/16 to 17/03/17

Approved Date	File Ref	SUB – Applicant	Address
02.11.2016	SUB/3841	Natural Bark & Compost Ltd	128-146 State Highway 1, Foxton
17.11.2016	SUB/3837	Target Developments Ltd	36C Palmer Road, Foxton
08.12.2016	SUB/3861	Margaret Adamson	31 Bond Street, Foxton Beach
19.12.2016	SUB/3870	McGruddy Holdings Ltd	Union Street, Foxton
22.02.2017	SUB/2017/5	Bodell Investment Co. Ltd	28 Signal Street, Foxton Beach
16.03.2017	SUB/2017/9	Christopher Long	52 Pratt Avenue, Foxton Beach

Land Use Resource Consents Approved – 10/10/16 to 17/03/17

Approved Date	File Ref	LUC - Applicant	Address
21.10.2016	LUC/3832	lan Ross Humphrey	6 Marine Parade South, Foxton Beach
10.11.2016	LUC/3856	ADP Design	8 Story Street, Foxton Beach
15.11.2016	LUC/3823	Homestead Concrete	56 Shortt Street, Foxton Beach
02.12.2016	LUC/3847	Richard Templeton	8 Linklater Avenue, Foxton Beach
06.12.2016	LUC/3874	Nasser Ahmed Ali Shehata	21 Robbie Street, Foxton Beach
14.12.2016	LUC/3867	Hessels Poultry Farm Ltd	128-146 State Highway 1, Foxton
02.03.2017	LUC/2017/8	Norman Cooper	7 Forbes Road, Foxton Beach

(ii) Road Names Approved

None during the reporting period.



Attachments

There are no attachments for this report.

Confirmation of statutory compliance

In accordance with section 76 of the Local Government Act 2002, this report is approved as:

- a. containing sufficient information about the options and their benefits and costs, bearing in mind the significance of the decisions; and,
- b. is based on adequate knowledge about, and adequate consideration of, the views and preferences of affected and interested parties bearing in mind the significance of the decision.

Signatories

Author(s)	Mike Lepper Customer and Regulatory Services Manager	MALLE
Approved by	Monique Davidson Group Manager - Customer and Community Services	Apandon.